Approximate Extent of Braintree East Proposed Development Boundary



Approximate Extent of Braintree East Proposed Development Boundary



Braintree East Solar Farm

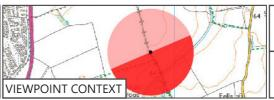




Viewpoint Location:
View Direction:
Camera Elevation:
Distance to Development:
Horizontal Field of View:
Date of Photography:

578836E 222390N 157° 64m AOD 172m 180 degrees 07.06.2022 Paper Size: Image Size: Camera: Lens: Camera Height: Time of Photography:

420 mm x 297 mm 112.97 mm x 398 mm Nikon D800 50 mm 1.5 m 07:35



Viewpoint 1: BOAT near Lanham Wood, Cressing





Braintree East Solar Farm



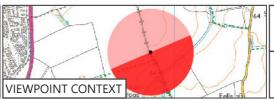


Viewpoint Location:
View Direction:
Camera Elevation:
Distance to Development:
Horizontal Field of View:
Date of Photography:

578836E 222390N 157° 64m AOD 172m 180 degrees 07.06.2022

Paper Size:
Image Size:
Camera:
Lens:
Camera Height:
Time of Photography:

420 mm x 297 mm 112.97 mm x 398 mm Nikon D800 50 mm 1.5 m 07:35



Viewpoint 1: BOAT near Lanham Wood, Cressing

Approximate Extent of Braintree East Proposed Development Boundary



Approximate Extent of Braintree East Proposed Development Boundary



Braintree East Solar Farm

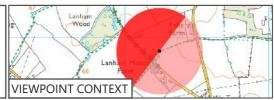




Viewpoint Location:
View Direction:
Camera Elevation:
Distance to Development:
Horizontal Field of View:
Date of Photography:

579242E 221907N Paper Size:
307° Image Size:
67m AOD Camera:
On Site Boundary Lens:
180 degrees Camera Height:
07.06.2022 Time of Photography:

420 mm x 297 mm 112.6 mm x 398 mm Nikon D800 50 mm 1.5 m 08:00



Viewpoint 3: PRoW near Lanham Farm Cottages





Braintree East Solar Farm

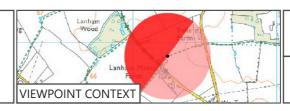




Viewpoint Location: View Direction: Camera Elevation: Distance to Development: Horizontal Field of View: Date of Photography: 579242E 221907N 307° 67m AOD On Site Boundary 180 degrees 07.06.2022

Paper Size:
Image Size:
Camera:
Lens:
Camera Height:
Time of Photography:

420 mm x 297 mm 112.6 mm x 398 mm Nikon D800 50 mm 1.5 m 08:00



Viewpoint 3: PRoW near Lanham Farm Cottages